

## Marine Notice No. 06 of 2024

Notice to all Shipowners, Fishing Vessel Owners, Agents, Shipmasters, Skippers, Fishers, Yachtsmen and Seafarers

# INFOMAR Hydrographic and Geophysical Surveys Celtic Sea, Atlantic Ocean and Irish Sea

#### 1. Notice of Activity

The Department of Transport has been advised by Geological Survey Ireland (GSI) and the Marine Institute that hydrographic and geophysical survey operations will be undertaken by INFOMAR in the Celtic Sea, Atlantic Ocean, western coastal areas and Irish Sea areas between 1 March 2024 and 30 December 2024, as follows:

Survey Vessel	Current Schedule	Location
	1 March 2024 – 30 December 2024	Atlantic Ocean, Western Coastal areas and Irish Sea
RV Tom Crean (Marine Institute	5 March 2024 – 25 November 2024	Atlantic Ocean and Celtic Sea

**Figure 1** in the Appendix at the end of this Marine Notice depicts the overview of the 2024 INFOMAR survey areas.

#### 2. Location of planned operations

RV's Keary, Geo, Mallet, Galtee and Lir are expected to carry out survey operations in three areas, as follows:

 In the Atlantic Ocean, West of Counties Galway and Mayo (see Figure 2 in the Appendix).

- An offshore area NW of Belmullet, County Mayo and western coastal areas stretching from Galway Bay to Malin Head, County Donegal (see Figure 3 in the Appendix).
- It is anticipated that these vessels will also survey in the **Irish Sea** adjacent to the Ireland/UK border from East of County Dublin to East of County Wexford and in coastal areas of County Dublin (see Figure 4 in the Appendix).

The **Atlantic Ocean site** east of the 30 Nm limit is denoted by the purple-coloured hatched area in **Figure 2**. The coordinates of the survey areas NE (near Achill Island) and SW (west of Aran Islands) are as follows:

NE Corner	54° 06.294'N	-010° 43.571'W
SW Corner	52° 03.757'N	-010° 50.234'W

The area **NW** of **Belmullet**, County Mayo, denoted in purple hatching in **Figure 3**, is bounded by the following coordinates:

NE Corner	54° 41.337'N	-009° 46.761'W
SE Corner	54° 21.197'N	-010° 00.419'W
NW Corner	54° 40.266'N	-010° 18.804'W
SW Corner	54° 20.967'N	-010° 29.170'W

**Inshore survey operations** will potentially take place **anywhere along the coast** between NW County Mayo and Malin Head, County Donegal. Detailed coordinates of these areas can be provided if necessary.

The offshore **Irish Sea area** is denoted in purple hatching in **Figure 4** and bounded by the following coordinates:

NE Corner	53° 31.302'N	-005° 22.654'W
SE Corner	52° 23.967'N	-005° 22.769'W
NW Corner	53° 31.421'N	-005° 26.854'W
SW Corner	52° 16.043'N	-005° 39.347'W

Coastal survey operations may take place around **County Dublin** and detailed coordinates can be provided if necessary.

RV Tom Crean is expected to carry out survey operations in the **Celtic Sea**, south of the 30 Nm limit, and potentially in the **Atlantic Ocean** west of Counties Kerry, Clare and Galway, west of the 30 Nm limit during the dates outlined above.

Specifically, the RV Tom Crean is expected to carry out survey operations in the Celtic Sea within the orange hatched area of **Figure 5** (see the Appendix), bounded by the following coordinates:

NE Corner	50° 55.451'N	-009° 34.461'W
SE Corner	49° 11.589'N	-009° 59.240'W
NW Corner	51° 01.062'N	-011° 11.361'W
SW Corner	49° 21.246'N	-011° 11.448'W

The RV Tom Crean will also undertake survey operations in the Atlantic Ocean within the orange hatched area of **Figure 6** (see the Appendix) bounded by the following coordinates:

North Apex	54°.07.147'N	-010° 47.992'W
East Apex	53° 03.473'N	-010° 50.746'W
SE Corner	52° 26.391'N	-011° 26.989'W
SW Corner	52° 25.955'N	-011° 44.689'W
West	53° 05.414'N	-011° 53.624'W

#### 3. Details of Survey Vessels

The Marine Institute will operate the vessel:

• RV Tom Crean (call sign EIYX3)

This vessel will display appropriate lights and markers and will be listening on VHF channel 16 throughout the course of the survey. The vessel will be towing a **magnetometer sensor** with a single cable of up to 200 metres in length and a **Moving Vessel Profiler cable** of variable length up to a maximum of 200 metres.

Geological Survey Ireland (GSI) will operate five vessels:

- RV Keary (call sign El-GO-9),
- RV Geo (call sign EI-DK-6),
- RV Mallet (call sign EI-SN-9),
- RV Lir (call sign EI-HI-2) and
- RV Galtee (call sign El-2F-G).

The vessels will display appropriate lights and markers and will be listening on VHF channel 16 throughout the course of the survey.

### 4. Purpose of survey

The INFOMAR Programme (Integrated Mapping for the Sustainable Development of Ireland's Marine Resource) is a jointly managed seabed mapping initiative between the Geological Survey Ireland and the Marine Institute, funded by Department of the Environment, Climate and Communications. Expanding upon its operational predecessor, the Irish National Seabed Survey, it has a focus on three sub-programme areas, namely:

- Data Acquisition, Management and Interpretation;
- Data Exchange and Integration;
- Value Added Exploitation.

Covering some 125,000 square kilometres of underwater territory, INFOMAR will produce integrated mapping products covering the physical, chemical and biological features of the seabed.

#### 5. Additional information

INFOMAR charts and information on a bay basis can be found on the website at: <a href="http://www.infomar.ie">http://www.infomar.ie</a>. Images, Bathymetry, Backscatter, Shaded Relief, and Classification pdfs are available.

INFOMAR offshore & Geological Survey Ireland onshore digital data can be downloaded via <a href="https://jetstream.gsi.ie/iwdds/index.html">https://jetstream.gsi.ie/iwdds/index.html</a>.

#### 6. Contact Details

Enquiries or supporting information in relation to the above programme should be directed by email to <a href="mailto:info@infomar.ie">info@infomar.ie</a>, or by phone to Marine Institute +353 91 387200 or Geological Survey Ireland +353 1 6782896.

All mariners are reminded of their responsibilities under the International Collision Regulations and of <u>Marine Notice No. 17 of 2007</u>, which gives general advice in relation to the activities of vessels engaged in survey work for hydrographic, seismic, fishing research and underwater operations.

The International Regulations for Prevention of Collisions at Sea (COLREGS) are implemented in Irish law by the *Merchant Shipping (Collision Regulations) (Ships and Water Craft on the Water) Order 2012* [S.I. No. 507 of 2012] and the *Signals of Distress (Ships) Rules 2012* [S.I. No.170 of 2012]. See Marine Notice No. 06 of 2013. These Statutory Instruments may be purchased by mail order from Government Publications, Office of Public Works, 52 St. Stephen's Green, Dublin 2; Tel: (01) 6476834/1890-213434. They are also available online at: <a href="https://www.irishstatutebook.ie">www.irishstatutebook.ie</a>.

**Note:** Marine Notices are issued purely for maritime safety and navigation reasons and should not be construed as conferring rights or granting permissions.

Irish Maritime Administration, Department of Transport, Leeson Lane, Dublin 2, D02 TR60, Ireland.

02/02/2024

Encl: Appendix: Figures 1-6

For any technical assistance in relation to this Marine Notice, please contact:

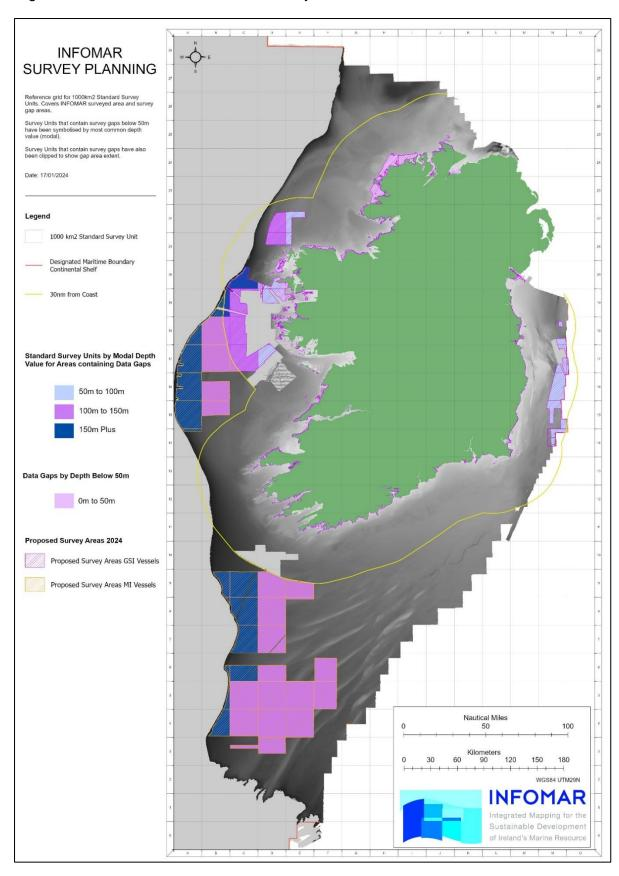
The Marine Survey Office, email: <a href="MSO@transport.gov.ie">MSO@transport.gov.ie</a>
For general enquiries, please contact the Maritime Safety Policy Division, email:

MaritimeSafetyPolicyDivision@transport.gov.ie

Written enquiries concerning Marine Notices should be addressed to:

Dept. of Transport, Maritime Safety Policy Division, Leeson Lane, Dublin 2, D02 TR60, Ireland. email: <a href="MarineNotices@transport.gov.ie">MarineNotices@transport.gov.ie</a> or visit us at: <a href="www.gov.ie/transport">www.gov.ie/transport</a>

Figure 1: Overview of 2024 INFOMAR survey areas.



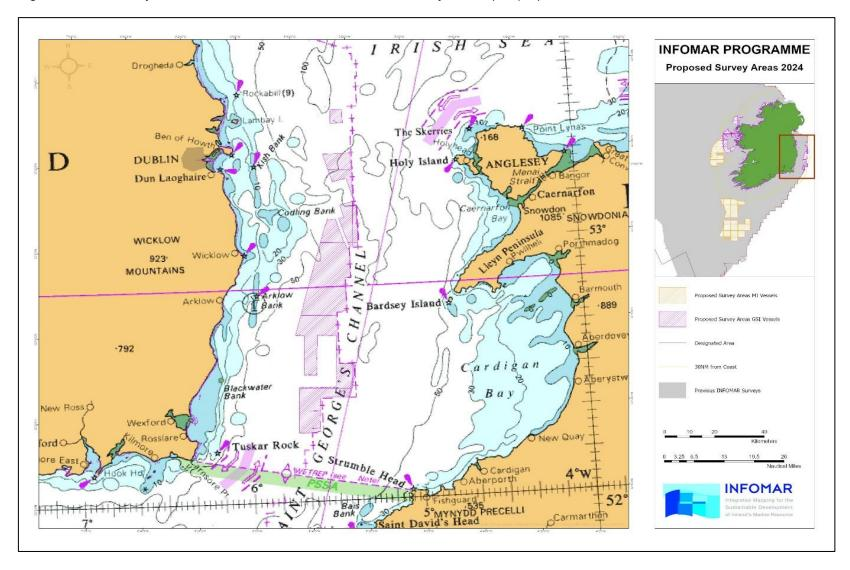
**INFOMAR PROGRAMME** Eagle Island Proposed Survey Areas 2024 NEPHIN BEG .. 802 210 RANGE fSInishturk (187) 292 95)Inishshark Killary Harbour MAUMTURK MOUNTAINS Proposed Survey Areas MI Vessels 128 roposed Survey Areas GSI Vessels Slyne Head 30NM from Coast 150 Previous INFOMAR Surveys Galway Bay 124 Aran(119) fS**INFOMAR** 146

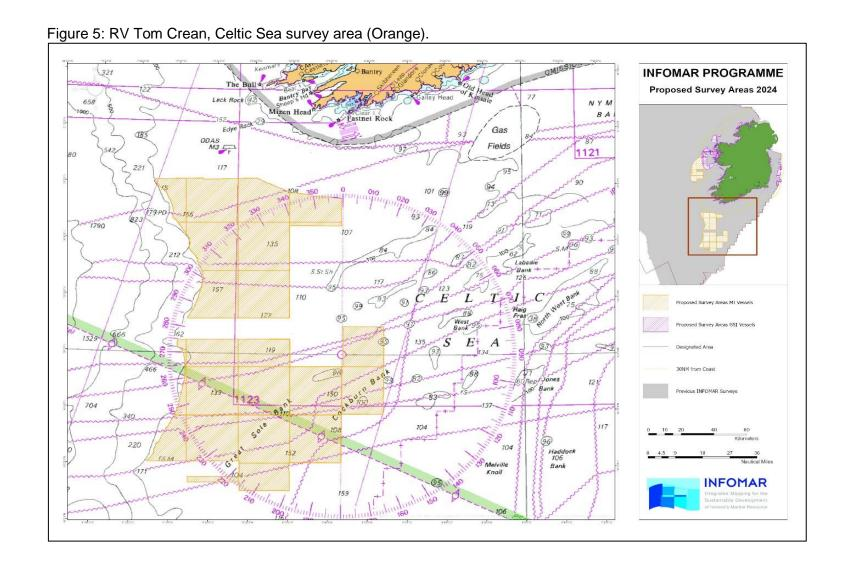
Figure 2: RV's Keary, Geo, Mallet, Galtee and Lir Atlantic Ocean survey areas (Purple)

**INFOMAR PROGRAMME** 400 Proposed Survey Areas 2024 107 (41) Inishtrahuli 2446 Malin Head (82) Tory Island 108 1588 2635 ODAS M4 Londonde 66 SPERRI MOUNTA Rathlin C O'Birne Island IRE Donegal Bay Previous INFOMAR Surveys The Stags Eagle Island O Ballina NEPHIN BEG **INFOMAR** RANGE

Figure 3: RV's Keary, Geo, Mallet, Galtee and Lir Atlantic Ocean North survey areas (Purple).

Figure 4: RV's Keary, Geo, Mallet, Galtee and Lir Irish Sea survey areas (Purple).





Page 10 of 11

Figure 6: RV Tom Crean Atlantic Ocean survey area (Orange).

